

nextmap





MIT:

Anonymous MIT student, Sreya Sengupta, Vijay Umapathy, Jeffrey Warren,

Oliver Wilder-Smith

Emerson Media Team:

Nicholas Vaky, Maximilian Wagenblass

Advisors:

Rich Fletcher



Nextmap is a platform agnostic toolkit for mobile data collection, processing, and dissemination with initial applications in disaster management and environmental conservation.

Project Parters

InnovGreen



Courtesy of Catholic Relief Services. Used with permission.

3 projects

CRS Questionnaire

Using off-the shelf solutions to fix the CRS cellphone-based survey.

For CRS representatives

CRS NextMap

Using SMS-based mapping to improve real-time communication and relief efforts in disaster situations.

For anyone in a disasterprone area

InnovGreen

Using GPS and a Windows

Mobile application to record

Agent Orange-deforested

areas for later analysis.

For InnovGreen employees

CRS: Bihar, India

CRS: 2,400 villages - 28k people across India

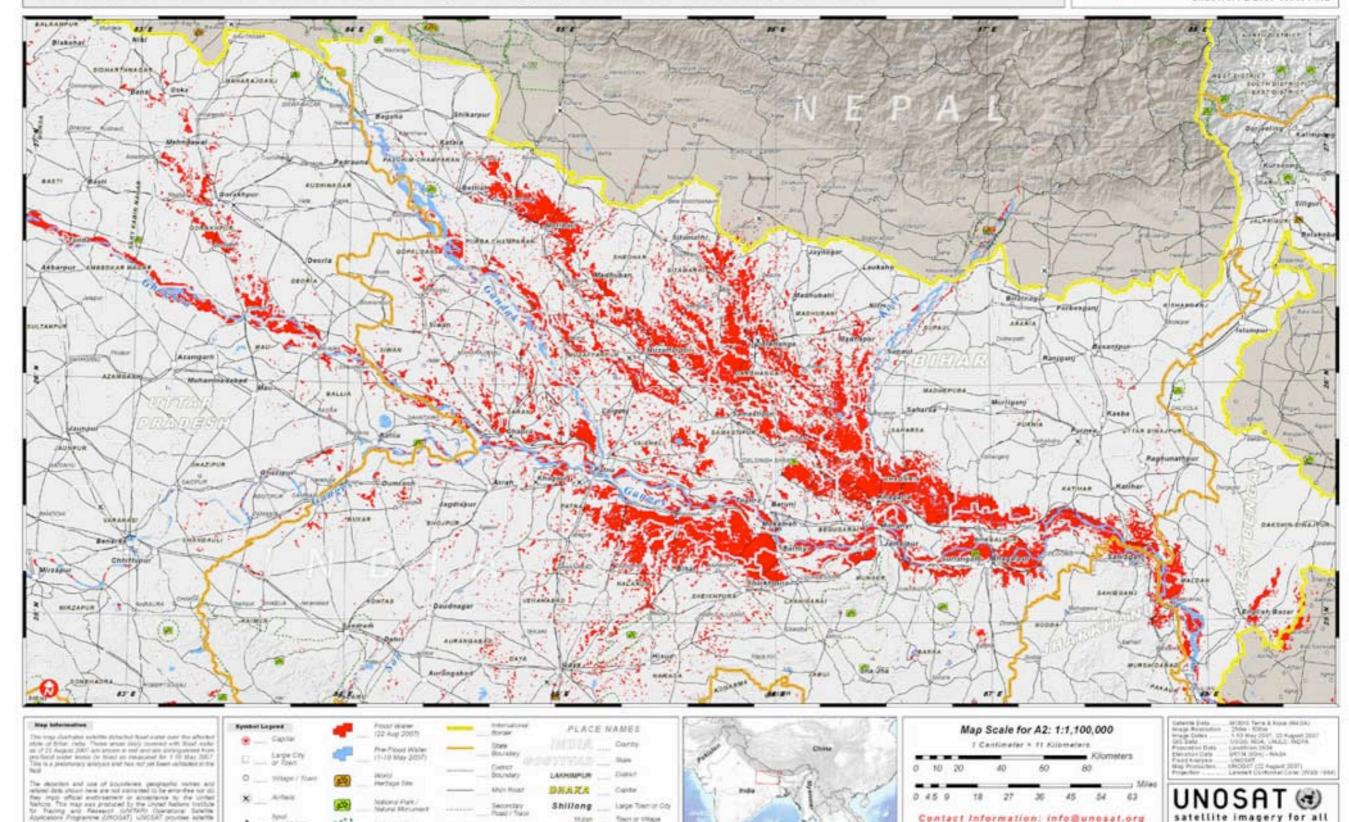
Map of Flood Water over the Affected State of Bihar, India

Flood Detection with MODIS Terra & Aqua Imagery Recorded on 22 August 2007



Contact Information: Info@unosat.org 24/7 Hotline: +41 76 487 4998 24 August 2007 Version 1.0

Glide No: FL-2007-000096-IND



Courtesy of UNOSAT.

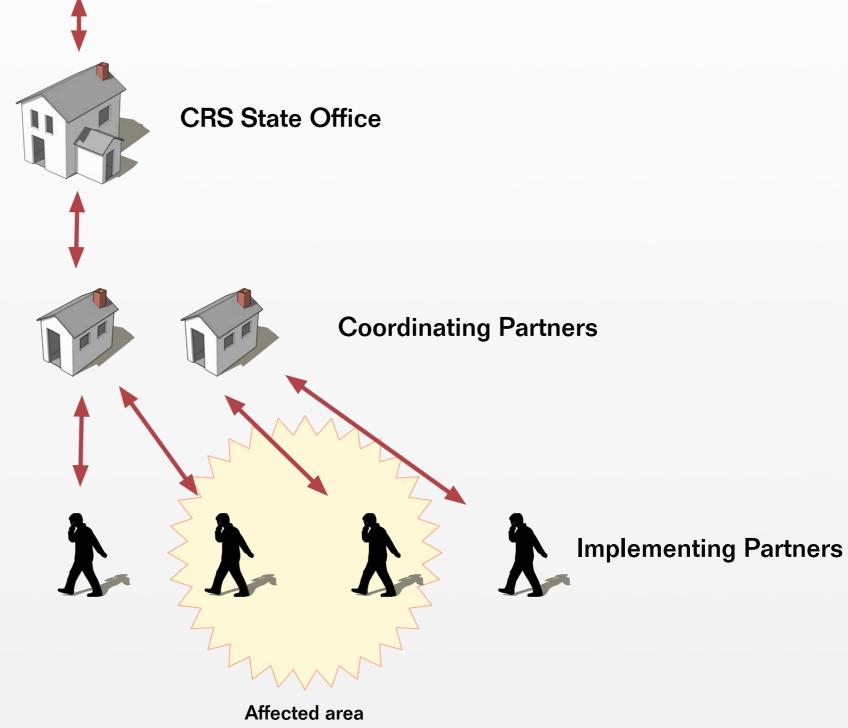
Map from http://unosat.web.cern.ch/unosat/asp/prod_free.asp?id=84.

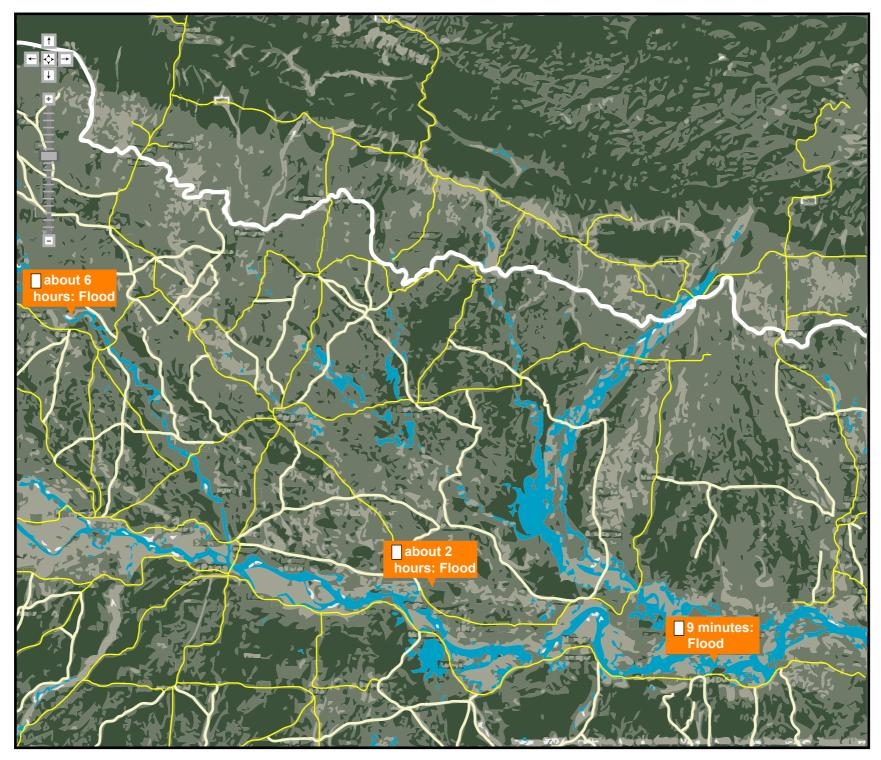
Heiges Rier/Law

CRS National Office (Delhi) CRS State Office

Currently paperbased communication takes 1 month for information to reach central office, and deploy response

CRS Need





Map by MIT OpenCourseWare, substituted for a Google Maps image.

nextmap.media.mit.edu

Existing solutions

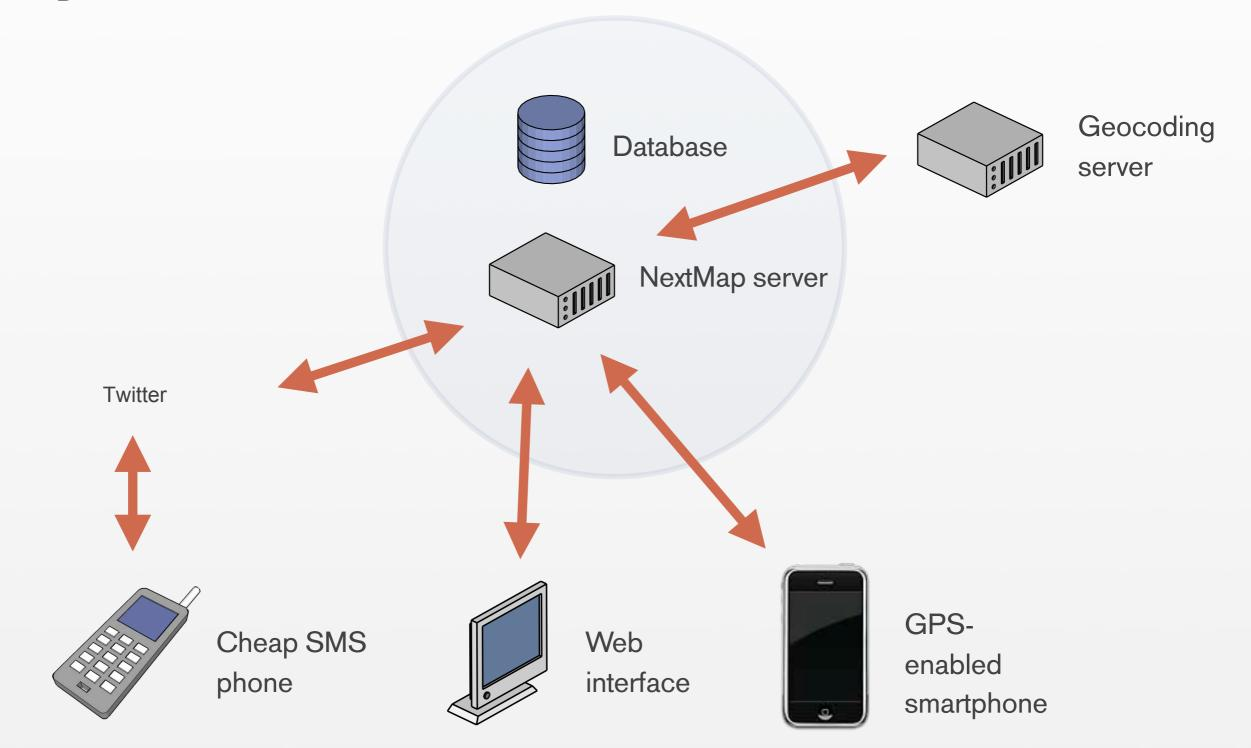
Too specific - i.e. only for law enforcement

Proprietary

Expensive hardware

One-way (Harvard's SMS emergency notification system)

System architecture





Modular SMS interface

Twitter FrontlineSMS

Clickatell

Financial sustainability - CRS

Questionnaire

Equipment cost:

\$50 per phone + service

\$23,000 for pilot = **20** villages &

28,400 people

Service cost:

High data density per message

Platform:

Java 2 Mobile Edition

NextMap

Equipment cost:

Uses existing phones

New phones available for

< \$12 + service

Service cost:

Outgoing SMS paid for by Twitter

Platform:

Any phone with SMS

InnovGreen: Vietnam

Agent Orange deforestation

InnovGreen Need

No reliable way for

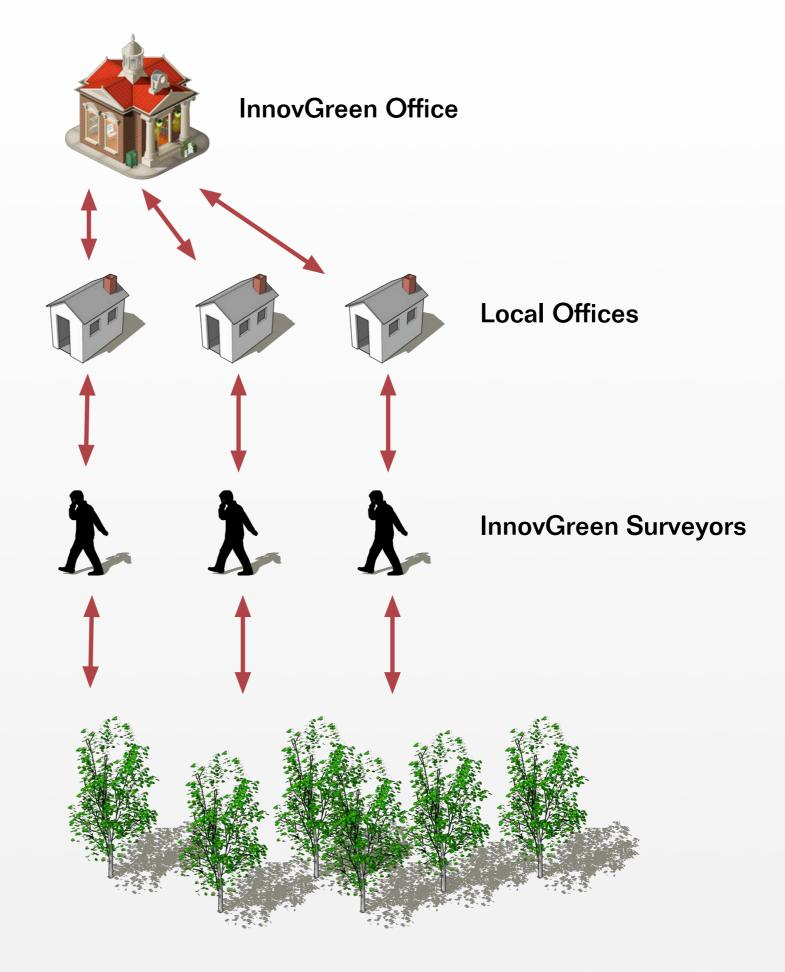
farmers to send data - text,

GPS location and images

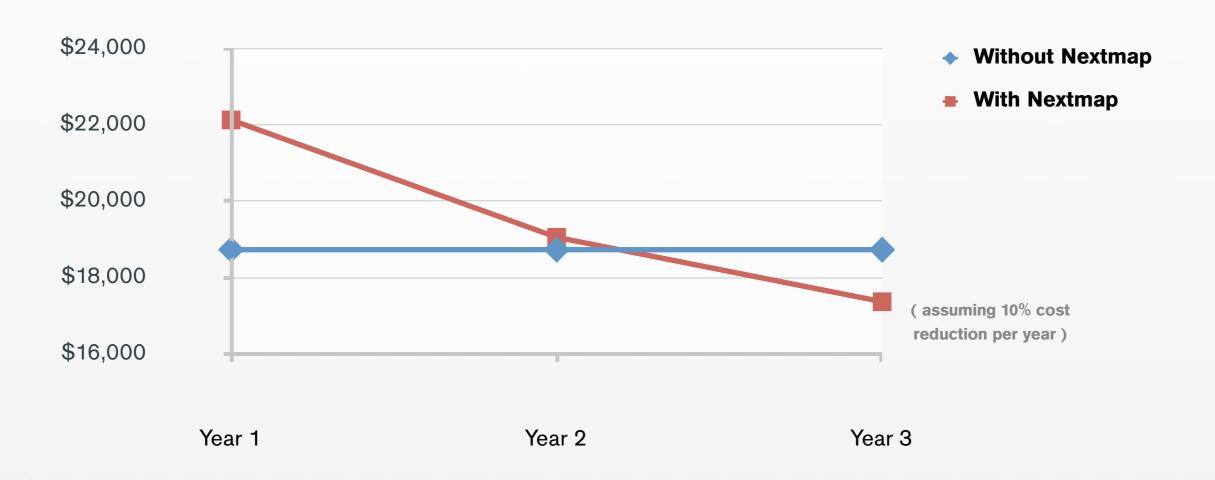
- from remote deforested

areas back to main

InnovGreen office.

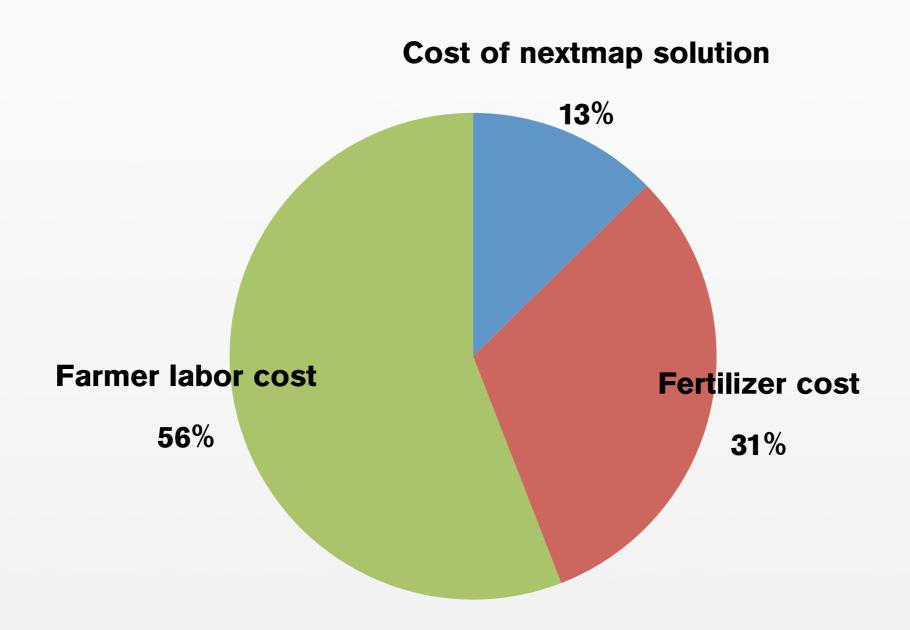


Financial sustainability - InnovGreen



Fertilizer and labor cost reduced to below current costs &without Nextmap) by year 3

Price breakdown



Key inputs

\$400	HTC Touch Diamond		
\$10	mobile service per month		
\$2,400	IT admin per year		
\$4	farmer's pay per day		
\$0.25	NPK Fertilizer per kg		

NextMap solution	Year 1	Year 2	Year 3
Mobile service	\$1,000	\$1,000	\$1,000
Server	\$2,400	\$1,200	\$1,200
Running cost of NextMap solution	\$3,400	\$2,200	\$2,200

Performance metrics

NextMap Survey

Response time saved by giving CRS officers cell-based forms instead of paper forms.

NextMap SMS

Ability of users to respond in real time to geographic data on floods in June 2009.

InnovGreen

Reduced expenses from more efficient use of fertilizer; greater availability of data on reforestation.

Conclusion

NextMap makes low-cost geographic data analysis and communication available to billions of cell phone users worldwide.



MIT OpenCourseWare http://ocw.mit.edu

MAS.965 / 6.976 / ES.S06 NextLab I: Designing Mobile Technologies for the Next Billion Users Fall 2008

For information about citing these materials or our Terms of Use, visit: http://ocw.mit.edu/terms.