11.943J/ESD.935 Urban Transportation, Land Use, and the Environment in Latin America: A Case Study Approach

14 March, 2002

Lecture 6 Part 1:

The Mexico City Metropolitan Area

The Mexico City Metropolitan Area (MCMA)



MCMA Topography and Meteorology

- Elevated basin 2240 m above sea level
 - 5000 km² plateau surrounded on E, S, W by mountain ridges (approx. 800-1000 m above basin)
- Altitude effects
 - Greater chance of incomplete combustion, higher emissions
 - Thinner air requires deeper breathing, more pollutants inhaled
- Subtropical latitude
 - Combined with the altitude, conducive to year-round ozone production, but particularly during dry winter months (including through thermal inversion)

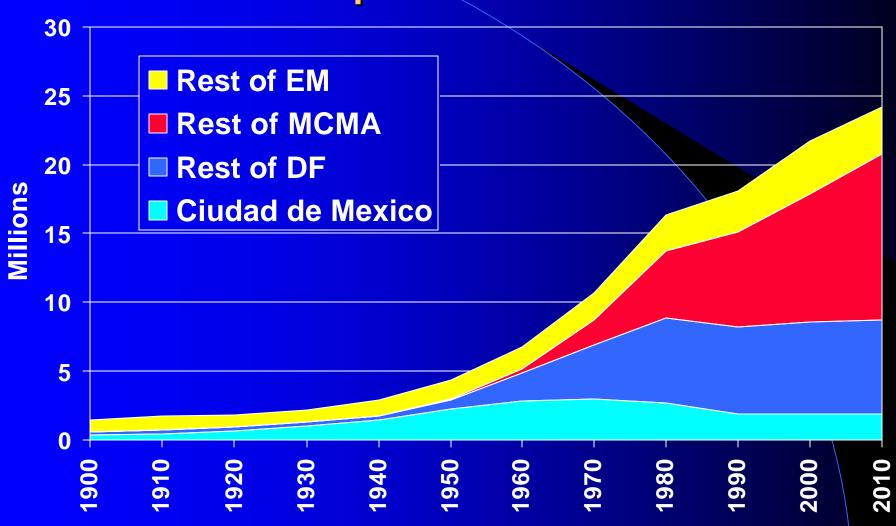
Thermal Inversion



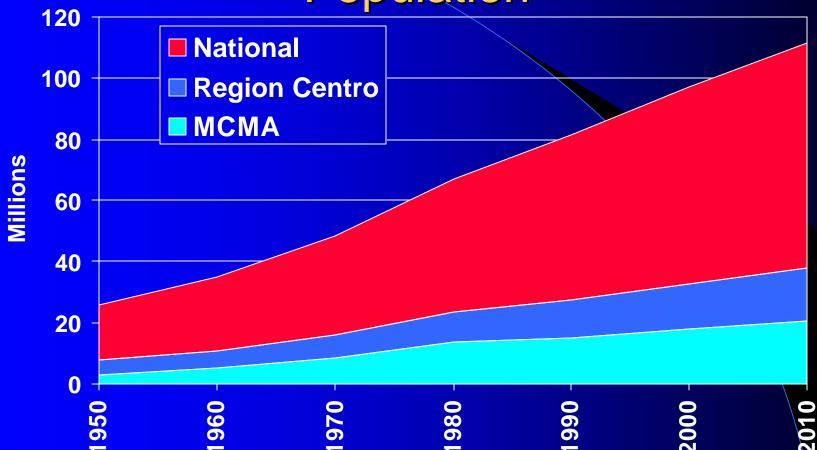
Evolution of the MCMA

- Population
 - 1950: 3 million
 - 2000: >18 million, 2nd largest city in world
- Urban Area
 - 1940: 118 km²
 - 1995: 1,500 km²
- Jurisdictions in the MCMA
 - Distrito Federal (DF), 16 delegaciones
 - State of Mexico (EM), 38 urbanized municipios
- The "Megalopolis" and the Región Centro
 - "Crown of cities" Puebla, Tlaxcala, Cuernavaca,
 Cuautla, Pachuca, Toluca (75-150 kms from city center)
 - States of Hidalgo, Morelos, Puebla, Querétaro, Tlaxcala

MCMA Population Evolution



MCMA, Central Region, and National Population



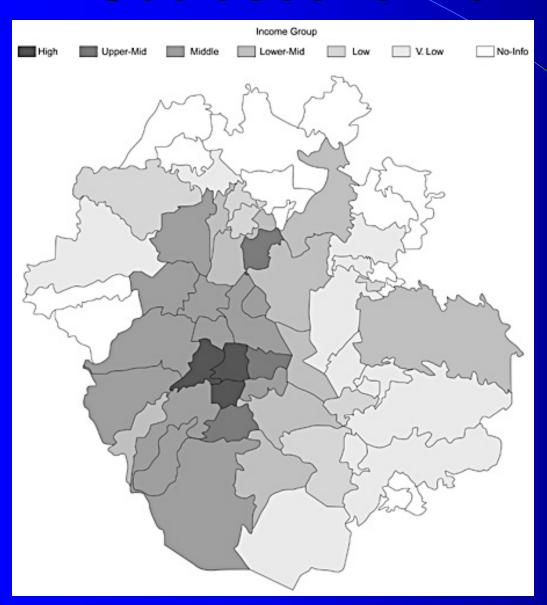
1950: MCMA 38% of Región Centro; 2000: 54%

1950: RC 30% of National; 2000: 34%

Population Growth & Demographics

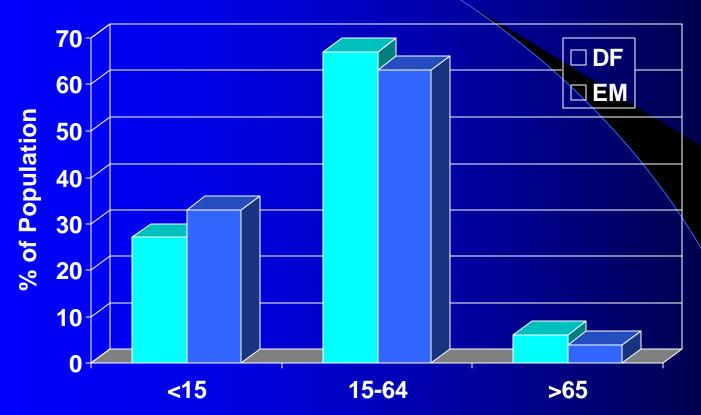
- Historical patterns influenced by migration
 - City as major national economic generator
 - Migrants to fringe communities
- In general, incomes decline from city center; with west/southwestern parts concentrating most wealth
 - A few delegaciones (in SW) have some degree of socio-economic integration
- Projected Future Growth to 2020
 - 1.5% to 2.0% annual
 - Primarily in State of Mexico
 - 26 million (or more?) by 2020; ~35 million, including "megalopolis"

Socioeconomic Distribution



- In MCMA 10% of wealthiest have 20 times more income than the 10% poorest (nationally 24 times higher)
- 50% of the population has just 19% of the wealth (same as national)
- 10% of population has
 40% of wealth (roughly same as national)
- Gini Coefficient in 1995: .43 (national .46)

Age Distribution

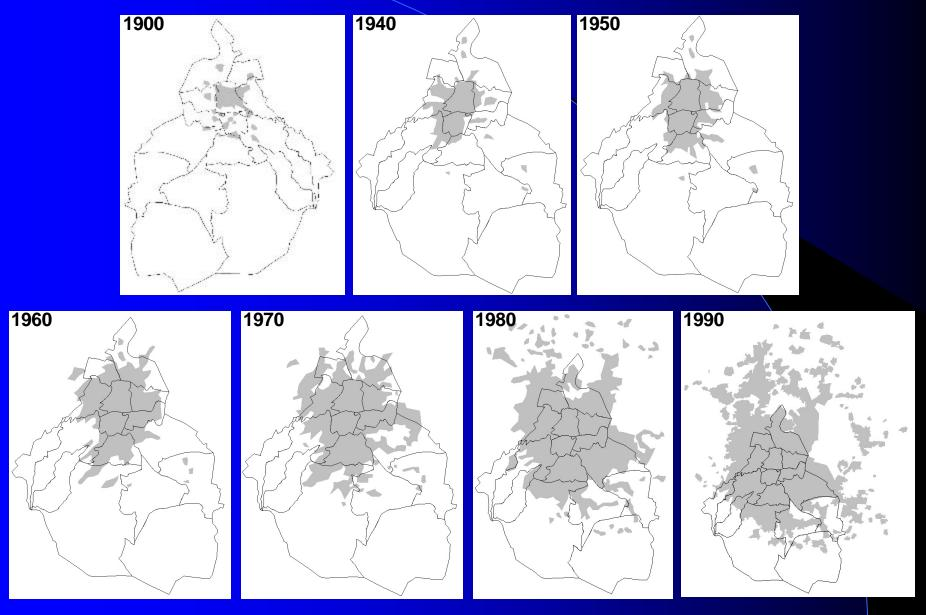


Declining fertility rates in recent years

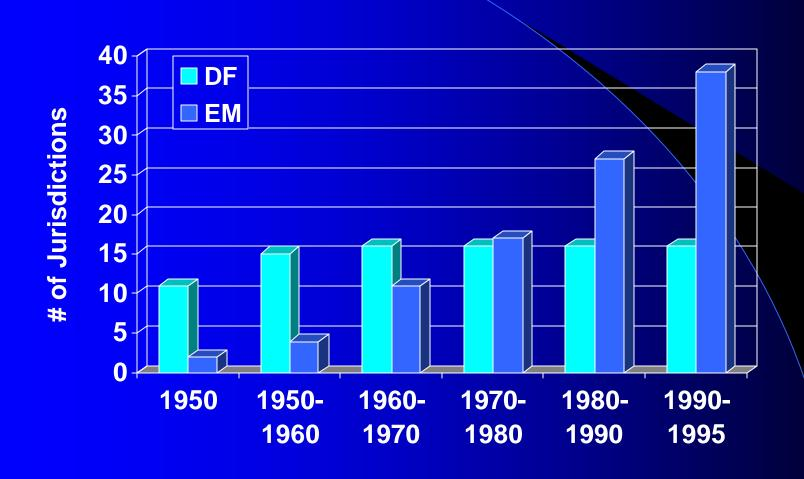
Urban Expansion – Influencing Factors

- Population growth
- Irregular settlements of poor & Real estate projects for higher income groups
 - Both have invaded natural areas
- Irregular settlements
 - House roughly 62% of MCMA population
 - occupy almost 50% of the urbanized area
- "Crown Cities" expansion and the merging of the "megalopolis"

Urban Expansion – the MCMA



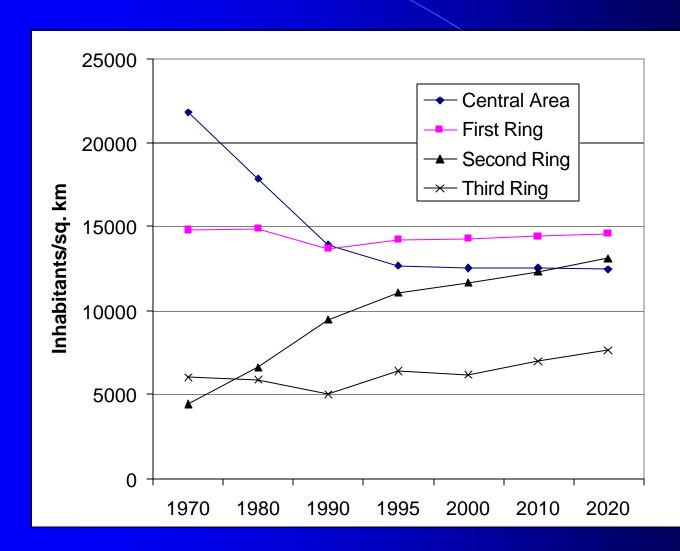
MCMA Jurisdictions



Population Densities

- Average MCMA-wide: ~12,000 km²
 - Population per apparent urbanized area
- In comparison
 - New York City: 9,100; NY Metro Area: 2,000
 - Los Angeles (city): 2,900; LA Metro: 2,000
 - Boston (city): 4,400; Boston Metro: 1,162
 - San Francisco (city): 6,000; SF Metro: 1,500
- MCMA influencing factors
 - "illegal settlements", varying efforts of government control (especially in the EM)

Population Densities in DF



Land Uses

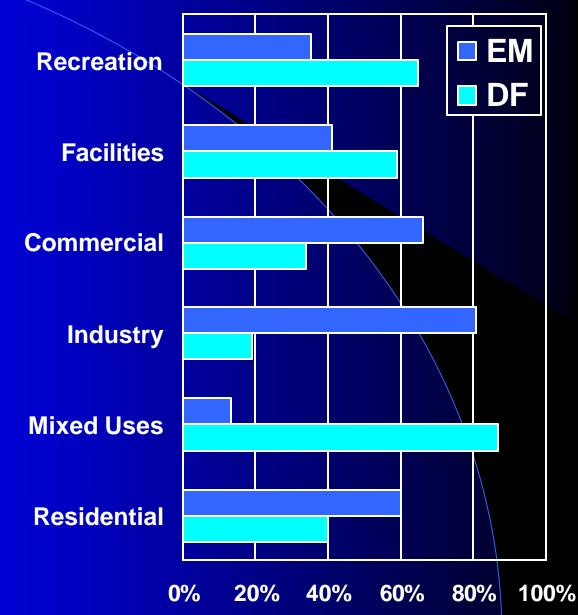
Percentage of MCMA Land Uses

Noteworthy Traits (87-97)

- Alarming loss of "open space" in EM: -72%; DF has double the open space per capita
- Net decline in industrial lands (especially in DF)
- Large growth in "facilities" (public buildings, etc.) in EM
- DF totals 60% of space dedicated to economic activities

Influencing Factors

- Industrial sites in DF limited by regulations; promoted through subsidies for location in "technology parks" in EM
- Social segregation, service quality – "Tiebout sorting"



Land Uses (1997)

Observations

- Spatially decentralized commercial areas
- Wealthier areas have access to significant open spaces & modern commercial services, isolated from industry
- "Commerce/Service" corridors
 (Paseo de la Reforma y Av.
 Insurgentes) that both end in
 large shopping centers –
 oriented towards wealthier
 West/Southwest
- Industry on important corridors
- In the (poorer) North and East, less general services, more industry and mercados populares (like La Merced)